

CONCEPTUAL DESIGN
REVIEW



### MATERIALS PACKAGE STAKEHOLDER & COMMUNITY INPUT

**APRIL 2022** 

### CONCEPTUAL DESIGN OVERVIEW





#### DESIGN OVERVIEW

- ► This project will upgrade and expand dedicated bicycle routes, improve accessibility, enhance pedestrian safety, improve crossings, enhance traffic and parking safety, and set the framework to improve the character of 1.4 km of Peninsula Road between Forbes Road and Main Street to reflect the local and unique "Ukee" sense of place.
- ► This project also includes design for a multi-use pathway (MUP) on Larch Road to provide a bypass route for the pedestrian and cyclist network to Matterson Road (see project area image below).

#### KEY DESIGN FEATURES

- Continuous sidewalks
- Designated cycle routes
- New crosswalk locations
- Improved crossings and intersections
- On-street parallel parking
- New road surfacing
- Street trees and boulevards
- Traffic calming using curb extensions

#### **COMMUNITY THEMES & PRIORITIES**



#### **PROJECT AIMS**





### DESIGN CROSS-SECTIONS



**BUFFER** 



# FORBES ROAD TO PACIFIC CRESCENT

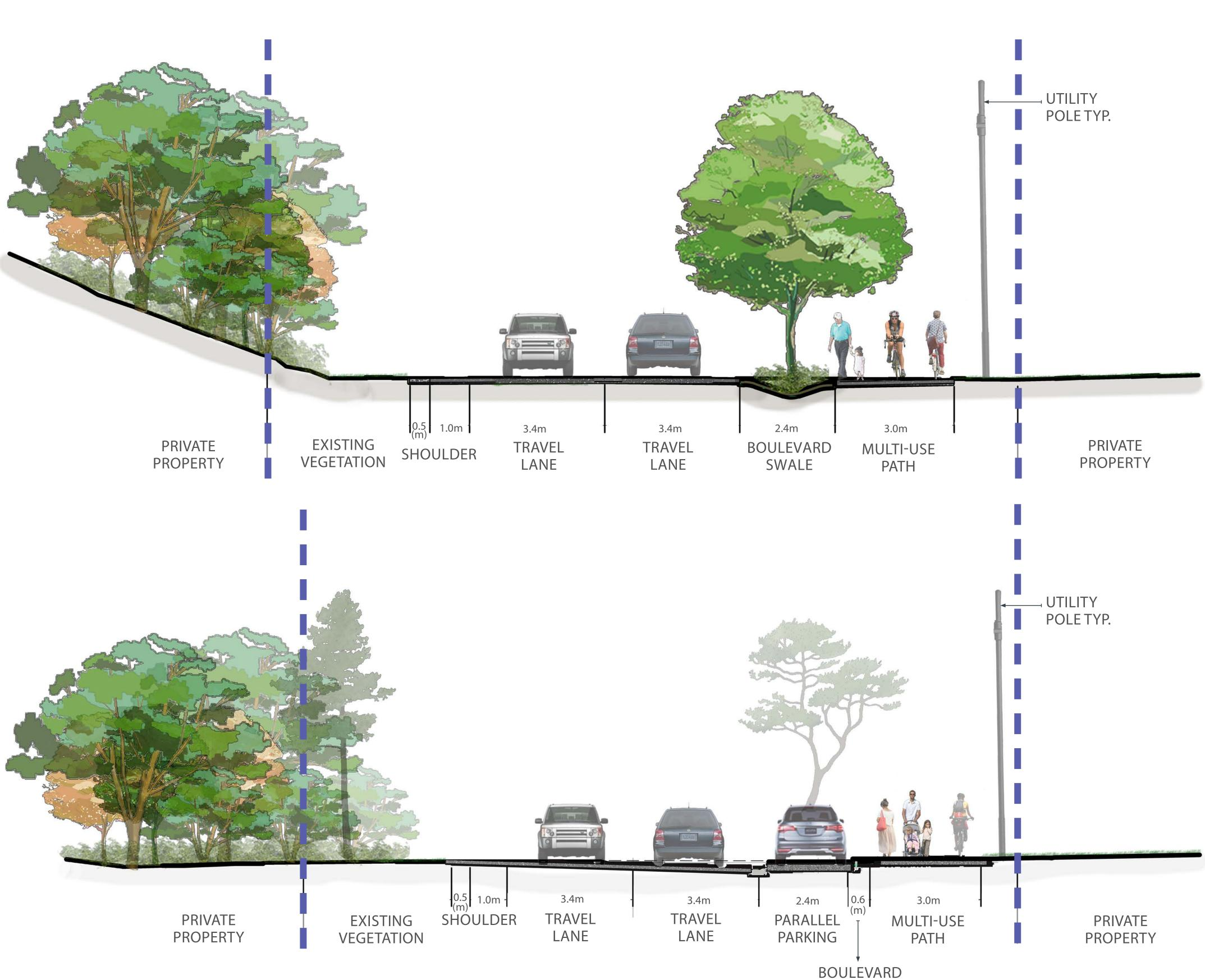
- Continuous 3.0m multi-use pathway (MUP) on south side of road, continuing west of town
- ► 2.4m wide landscape boulevard buffer to separate MUP from travel lanes and collect rainwater from the road
- Gravel and paved shoulder on north side
- ► Road travel lanes suitable for trucks and buses



# PACIFIC CRESCENT TO SEAPLANE BASE ROAD

- ► Continuous 3.0m multi-use pathway (MUP) on south side of road
- 0.6m boulevard buffer to separate MUP from parked cars and car door swing
- ► Parallel on-street parking on south side to support businesses
- ► New curb and gutter added
- ► Gravel and paved shoulder on north side





### DESIGN CROSS-SECTIONS





### SEAPLANE BASE ROAD TO HEMLOCK STREET

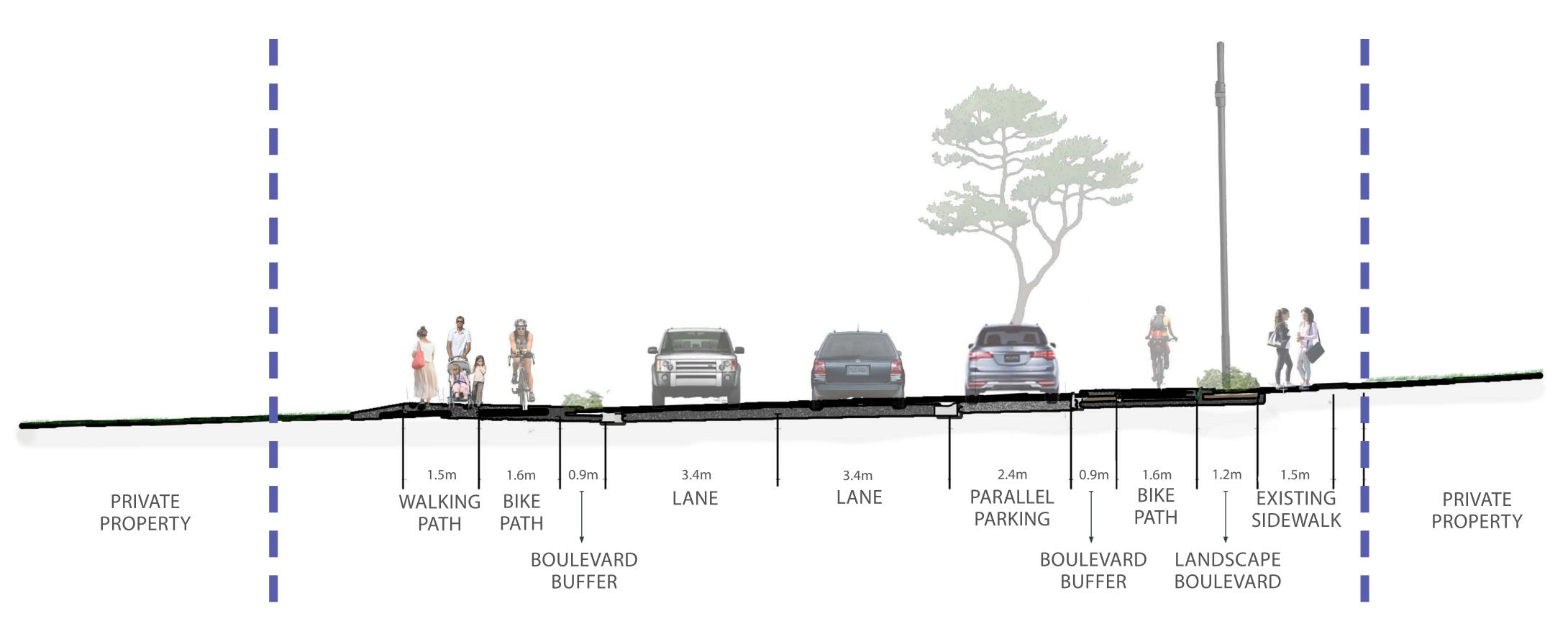
- ► Continuous existing south sidewalk (1.5m width)
- ► New continuous north walking path (1.5m width)
- ► New raised and separated cycle paths, both sides
- ► New curb and gutter to form boulevards
- ► Landscape boulevard added to improve aesthetics and provide separation
- Parallel on-street parking on south side to support businesses

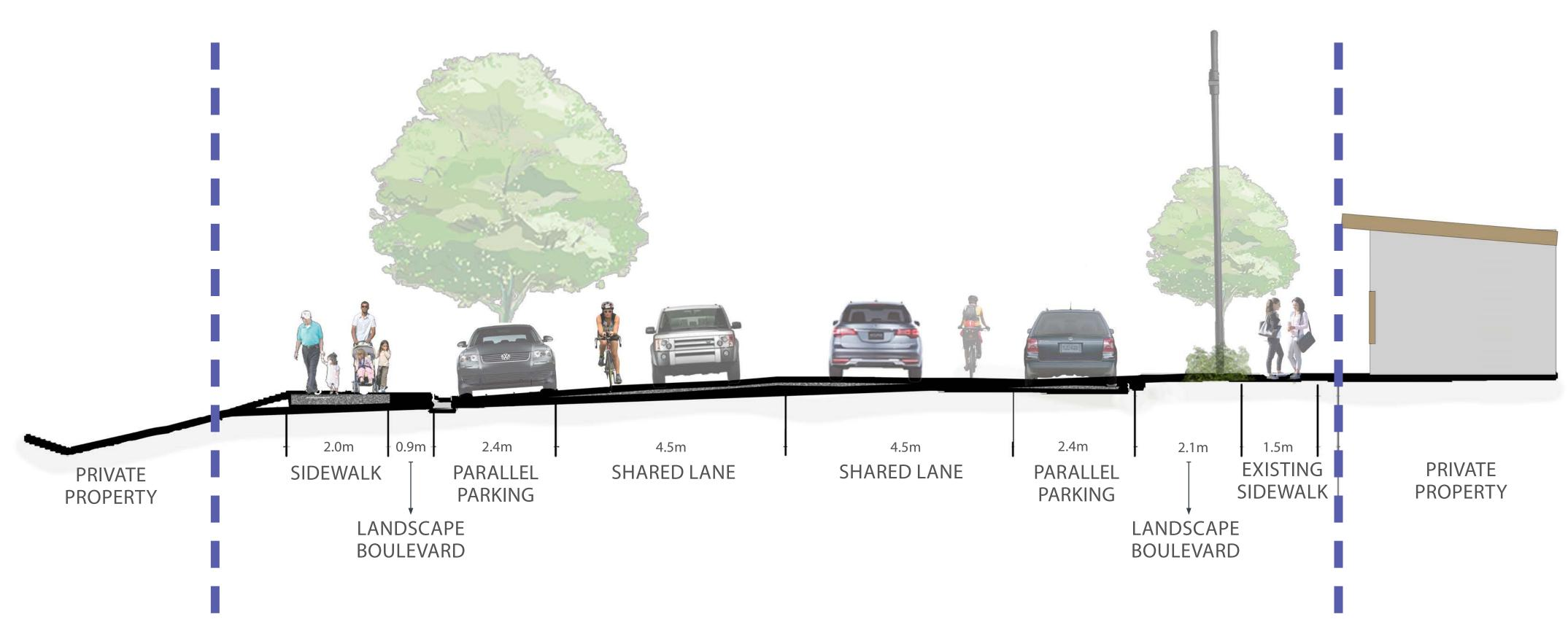


#### BAY STREET TO MAIN ST

- ► Continuous sidewalk (1.5-2m width) both sides
- ► Landscape boulevard (0.9-2.5m width) both sides to provide separation from road
- ► Parallel on-street parking on both sides to support businesses
- ► New curb and gutter added to form boulevards
- Shared lane for motorists and cyclists
- ► MUP bypass route for cyclists of all ages and abilities via Larch Road



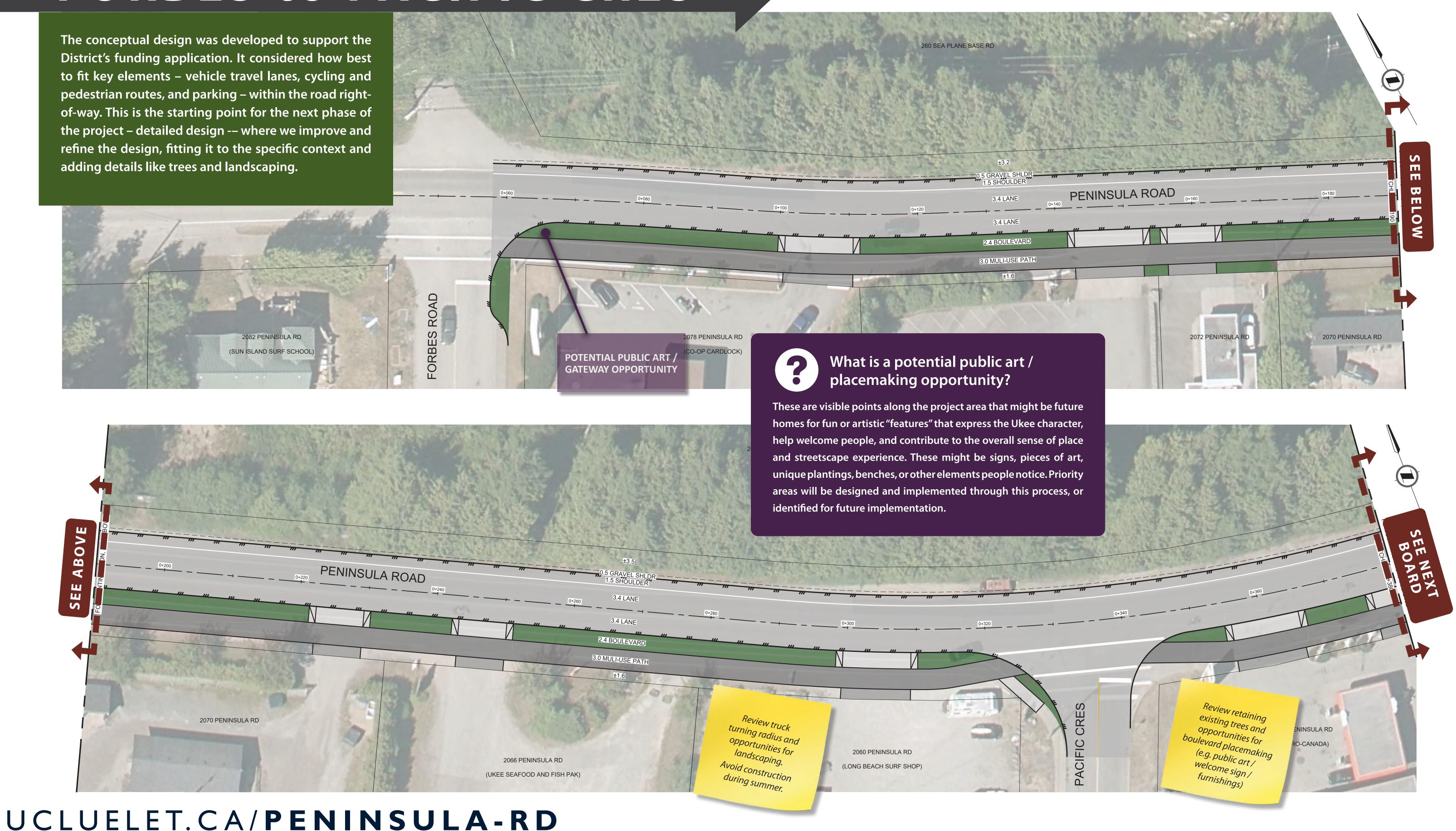








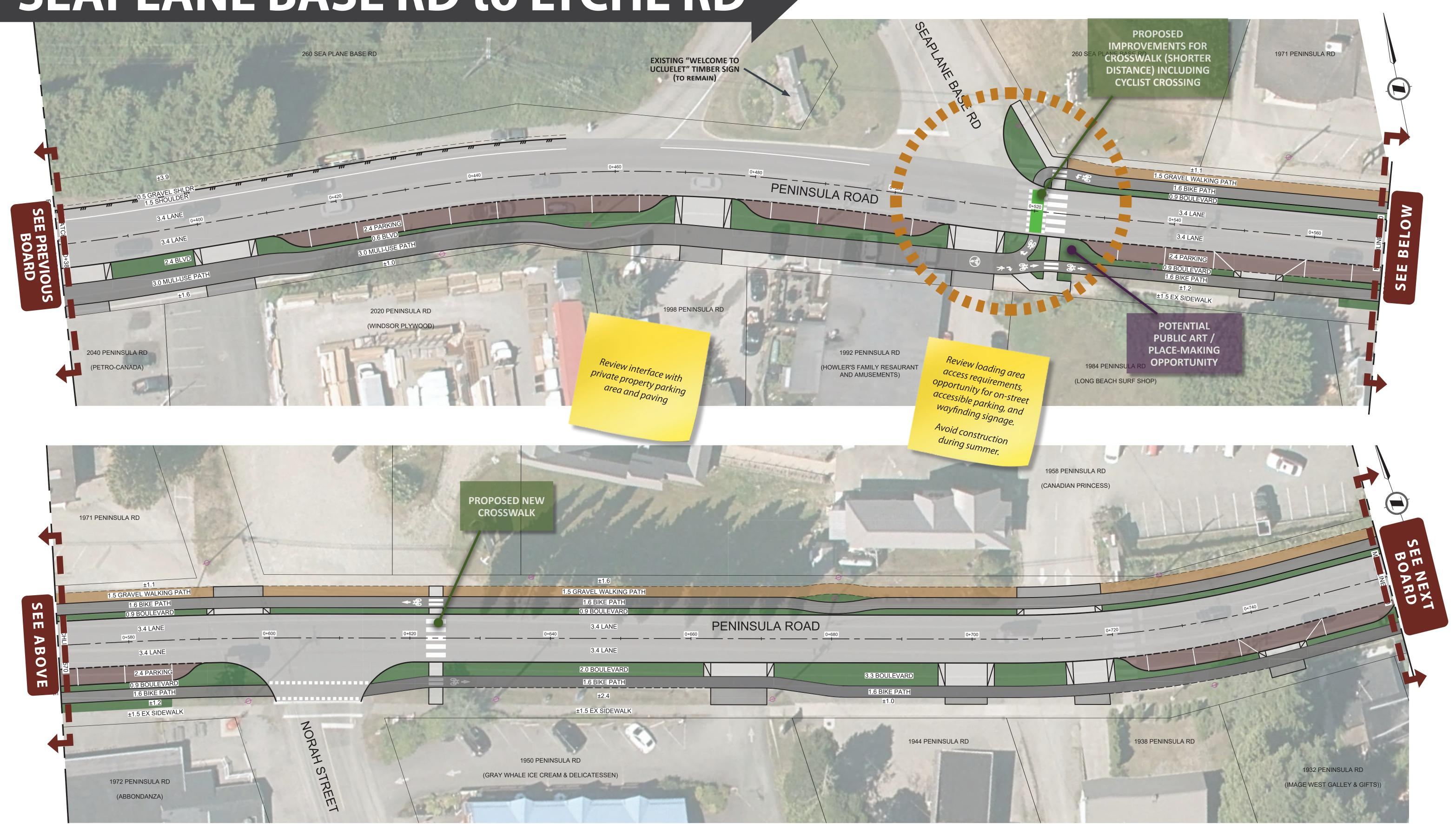
### FORBES to PACIFIC CRES







SEAPLANE BASE RD to LYCHE RD



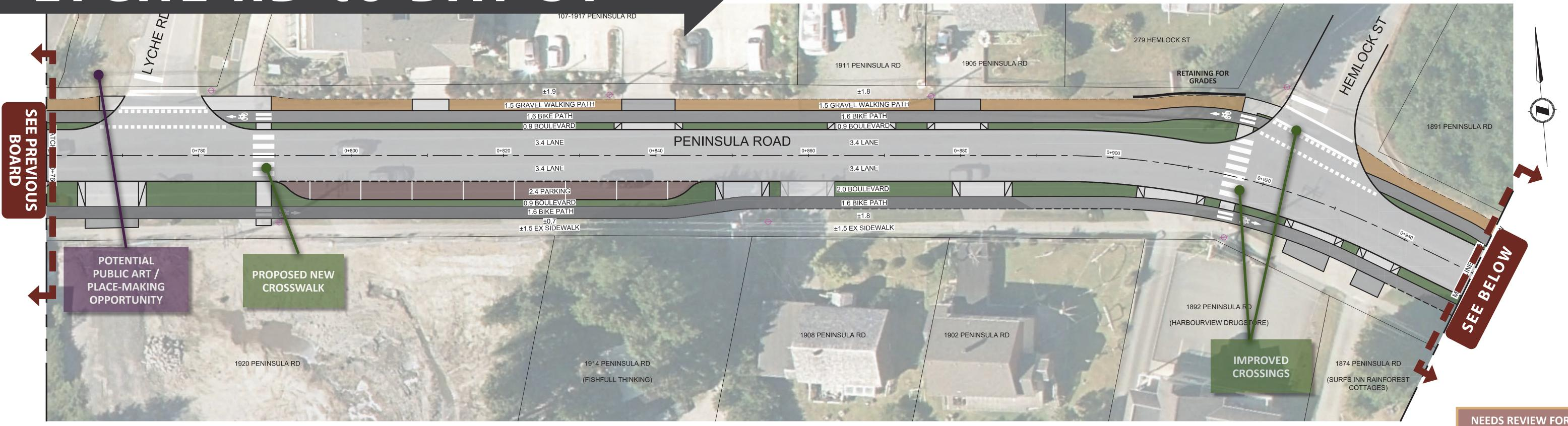


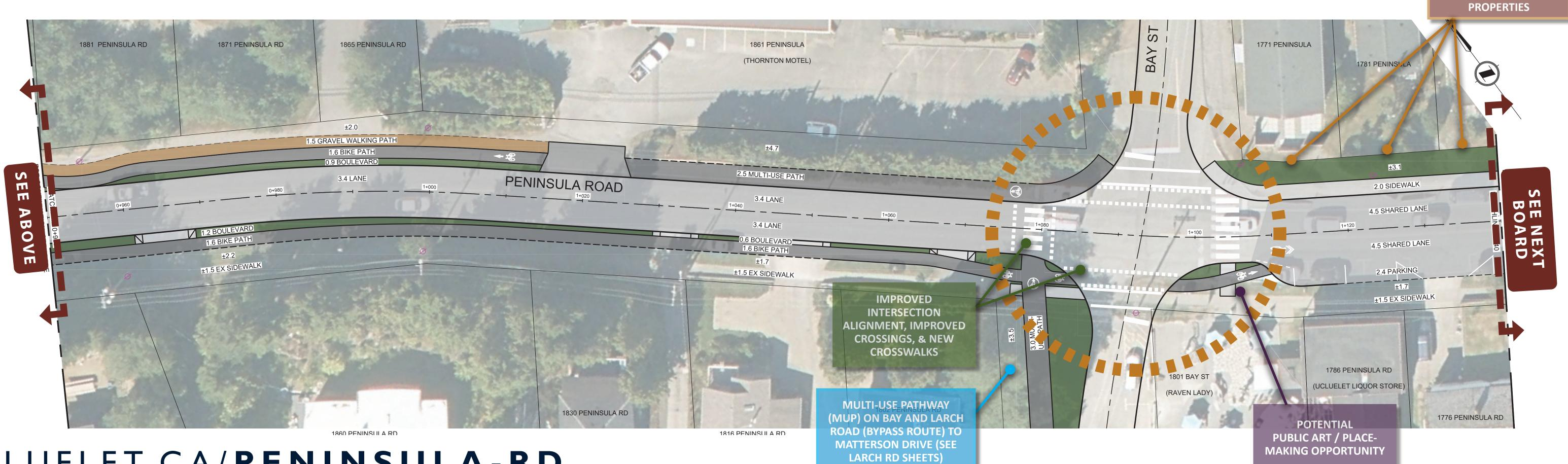


**ACCESS & PARKING** 

FOR ADJACENT



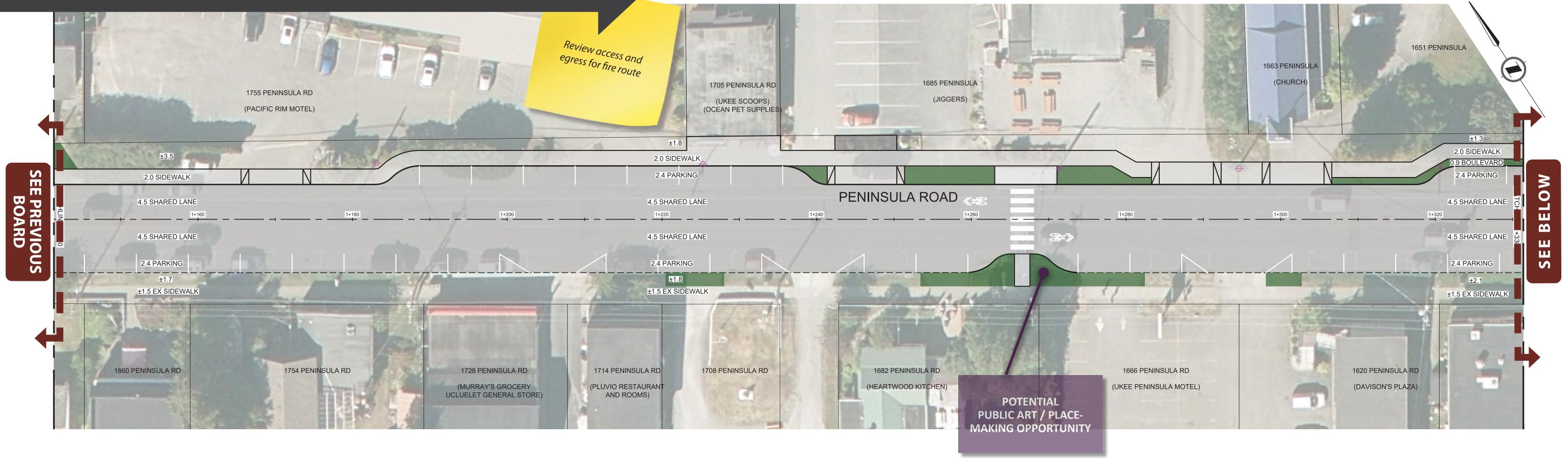


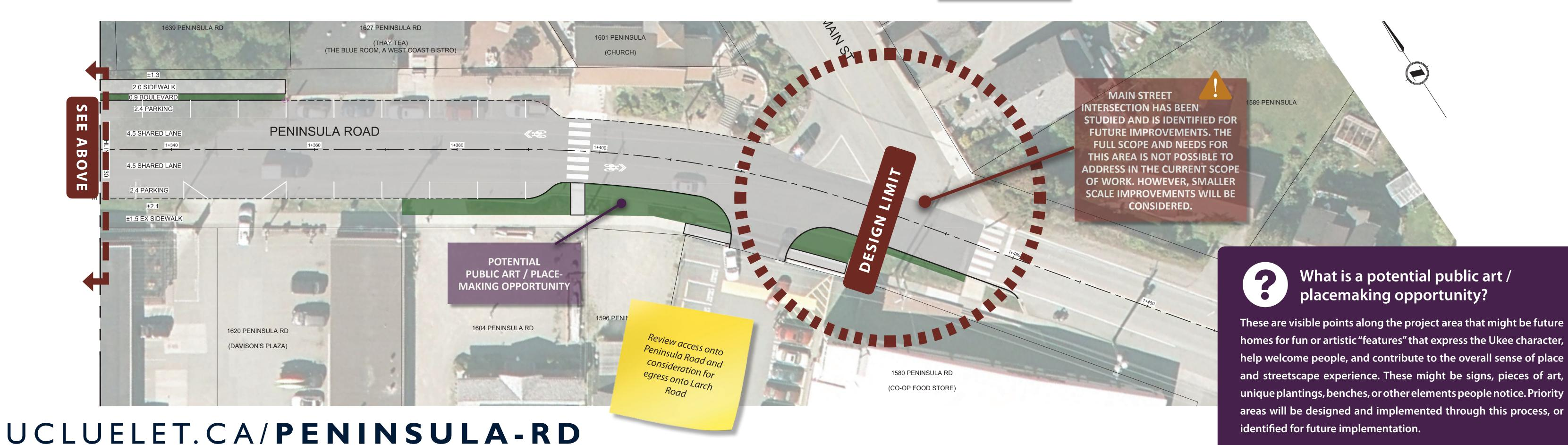






### BAY ST TO MAIN ST









### LARCH RD 1 of 2









